TWP Cloud Behavior Analyses -Approaches for Model Validation with ACRF Observations Andrew M Vogelmann¹, Ed Luke¹, Courtney Schumacher², Mike Jensen¹, Erwin Boer³, Pavlos Kollias⁴, Minghua Zhang⁵ ¹ Brookhaven National Laboratory, ² Texas A&M University, ³ LUEBEC, ⁴ McGill University, ⁵ State University of New York at Stony Brook

OBJECTIVE

Help improve model parameterizations of clouds and convection by extending the local cloud ACRF TWP observations to the broader TWP region. Approaches determine cloud dependences on: Cloud life cycle stage, Cloud regime, and Convective regime.



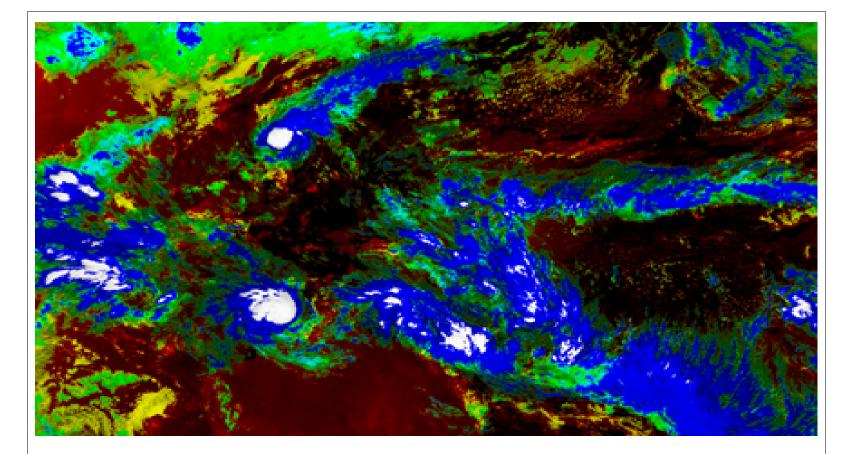
Preliminary tests provided of an artificial neural network, trained on C-Pol data, that uses infrared satellite data to determine precipitation regimes.

• Encouraging results show skill in most classes, including the difficult

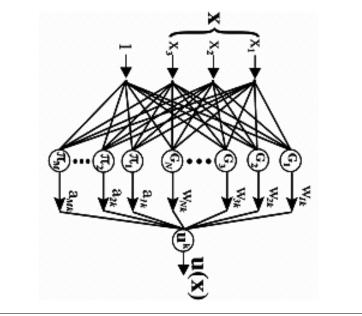
We report on determining precipitation regimes from satellite data.

Cloud Types & Regimes

An artificial neural network identifies cloud types using infrared data, enabling full diurnal coverage.

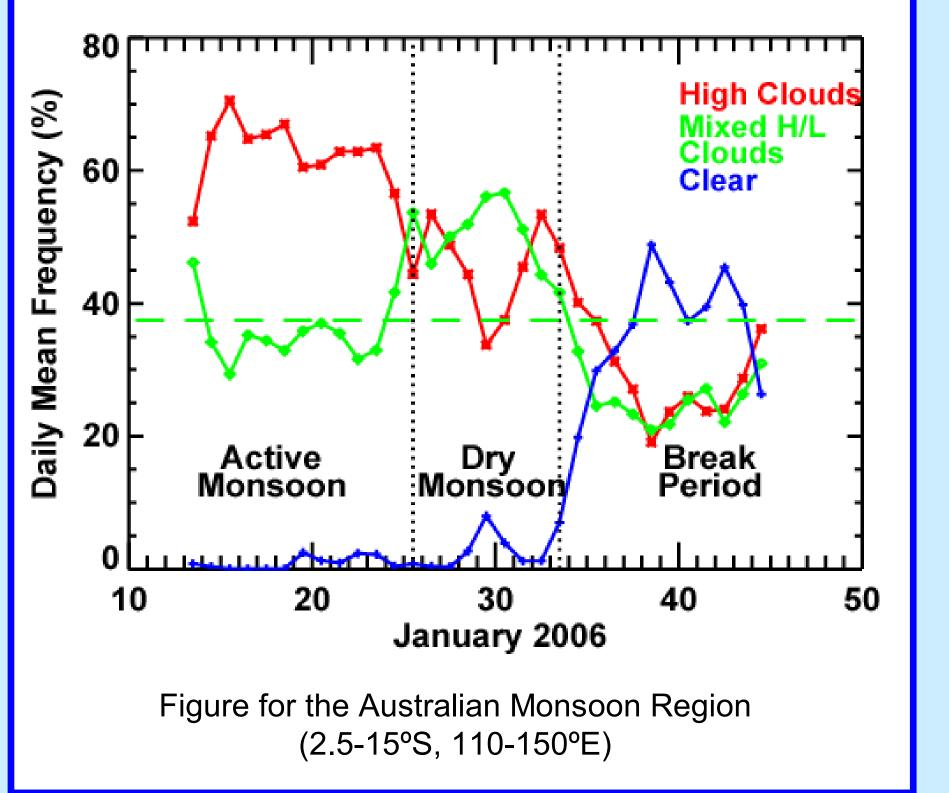


False color image for the TWP region using visible **and** infrared data.



Convective Regimes

Combinations of these cloud types identify the convective regimes encountered during the TWP-ICE Period: active monsoon, dry monsoon, and break period.



- stratiform-anvil discrimination.
- Differences arise between comparable neural net trainings that will be the addressed in further research.

regimes.

• We test an artificial

neural network, trained

on C-Pol data, that uses

infrared satellite data to

determine precipitation

TWP picture of precip-

itation regimes

Result will enable a trans-

Precipitation Regimes

Precipitation regimes include (e.g., Jakob & Schumacher, 2008):

Shallow convection (tops < 4 km) Mid-level convection (tops 4-8 km) Deep convection (tops > 8 km)

Stratiform rain Non-precipitating thick anvils (no rain at 2.5 km, tops > 6 km)

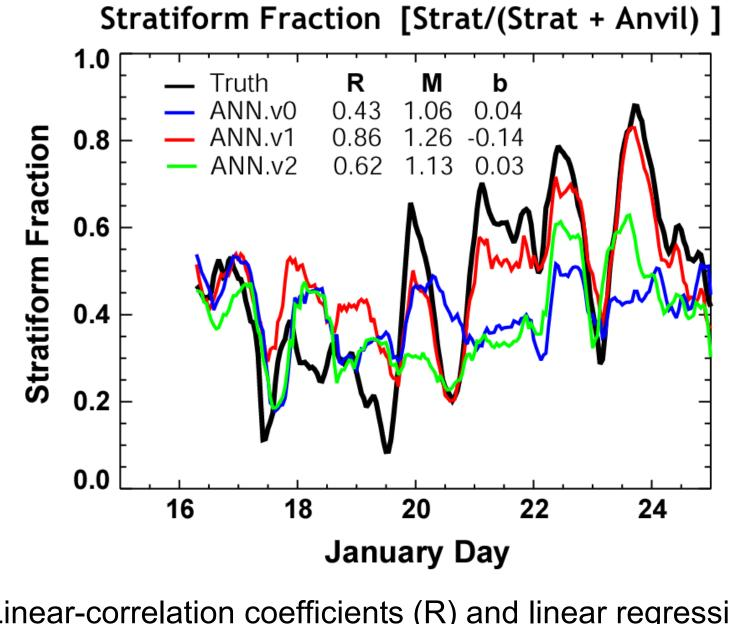
Predicting TWP-ICE Precipitation Regimes Active Dry Break Monsoon Period R 1.0 0.8 0.6 0.4 0.95 0.98 0.98 0.98


BMRC C-Pol Radar



Located 25 km NE of the Darwin
Full volume scan every 10 min

Distinguish Stratiform from Anvil?





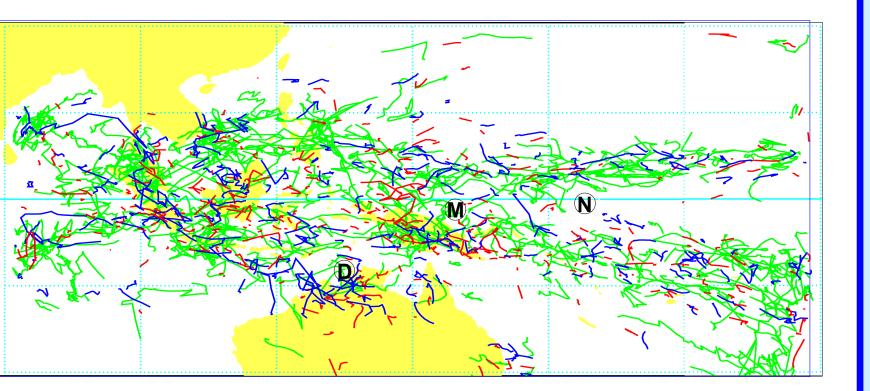
Neural net result using only infrared data, color coded by cloud type: **Cumulus, Low cloud,** Low or mid-level, **Mixed (Thin & thick cirrus, or Mixed hi/lo), Thin cirrus, Thick cirrus, Boiler plate,** Deep convective, **Clear.**

Cloud Regimes

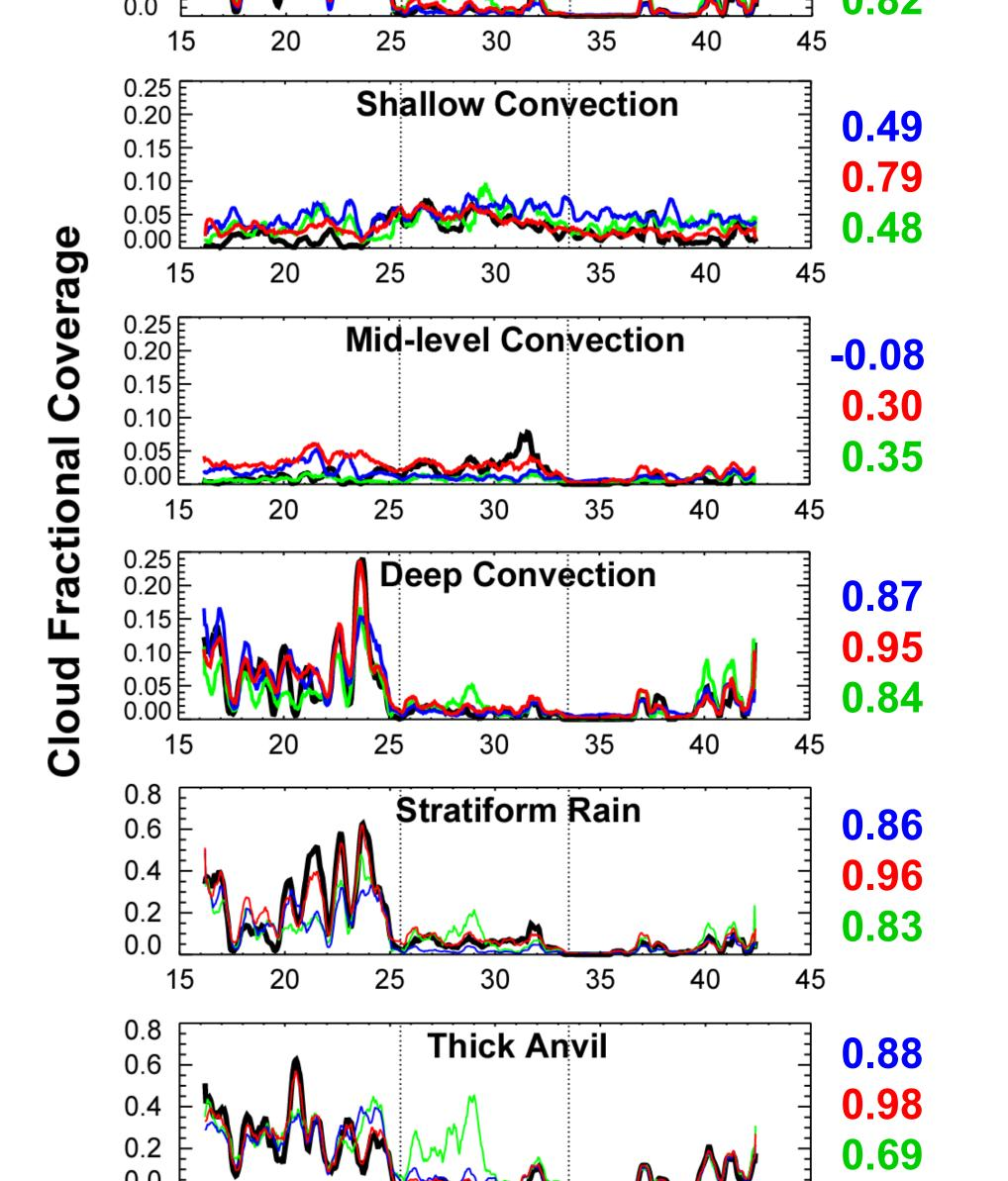
With the success of identifying cloud types, modifications are underway to identify cloud regimes (Jakob and Tselioudis, 2003; Rossow et al., 2005) with full diurnal coverage.

Cloud Life Cycle Stage

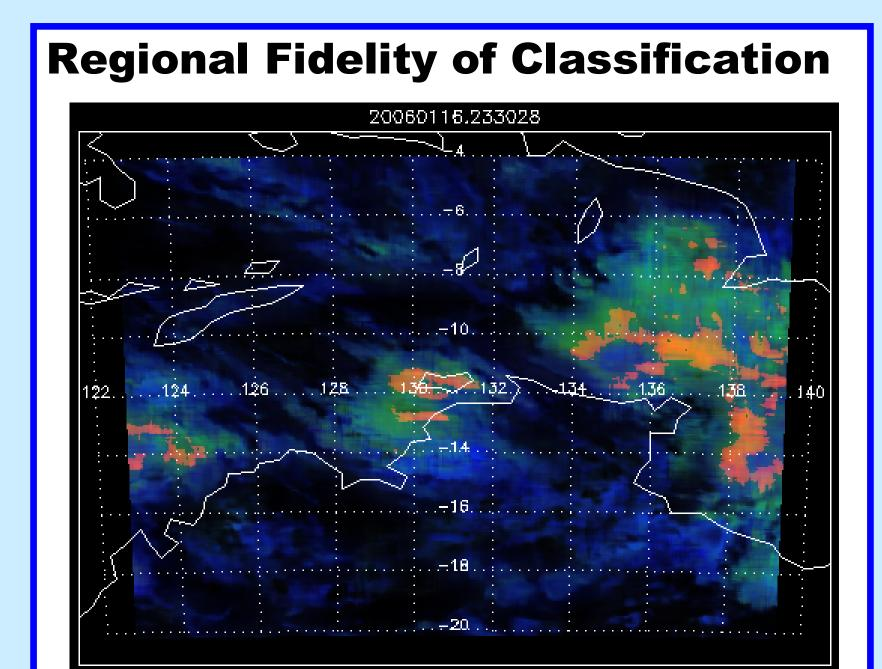
Cloud life cycle stage is determined using a satellite cloud identification & tracking algorithm (Boer and Ramanathan, 1997).



Mesoscale Convective System paths determined by our cloud tracking algorithm and their duration: t 6 hrs, 6 < t 12 hrs, t > 12 hrs. TWP ACRF sites indicated.



Linear-correlation coefficients (R) and linear regression terms (M,b) provided for the TWP-ICE "Wet Monsoon" period for the 3 ANN versions.



References

Boer, E.R. and V. Ramanathan, 1997: Lagrangian Approach for Deriving Cloud Characteristics from Satellite Observations and Its Implications to Cloud Parameterization. *J. Geophys. Res.*, 102 (D17): 21383-21399.

Jakob, C., and C. Schumacher, 2008: Precipitation and latent heating characteristics of the major Tropical Western Pacific cloud regimes. *J. Climate*, accepted.

Jakob, C., and G. Tselioudis (2003), Objective identification of cloud regimes in the Tropical Western Pacific, *Geophys. Res. Lett.*, 30(21), 2082, doi:10.1029/2003GL018367.

Rossow, W.B., G. Tselioudis, A. Polak, and C. Jakob, 2005: Tropical climate described as a distribution of weather states indicated by distinct mesoscale cloud property mixtures. *Geophys. Res. Lett.*, 32, L21812, doi:10.1029/2005GL024584.

15 20 25 30 35 40 45

January 2006

Three artificial neural network (ANN) trainings given by colored lines, and truth by black. Linear-correlation coefficients (R) given at right.

Future Work

Complete artificial neural networks for identifying cloud and precipitation regimes.

Create "simulators" that enable 1:1 matching between observations and simulations by regional & climate models for validation. Predicted precipitation classes (ANN.v0) over Northern Australia. BLUE=Anvil, GREEN=Stratiform rain, and RED=Deep convection.

Contact author Andy Vogelmann vogelmann@bnl.gov 631-474-4424